WHAT IS THE HIGHWAY 29 CORRIDOR STUDY?

About the Study:

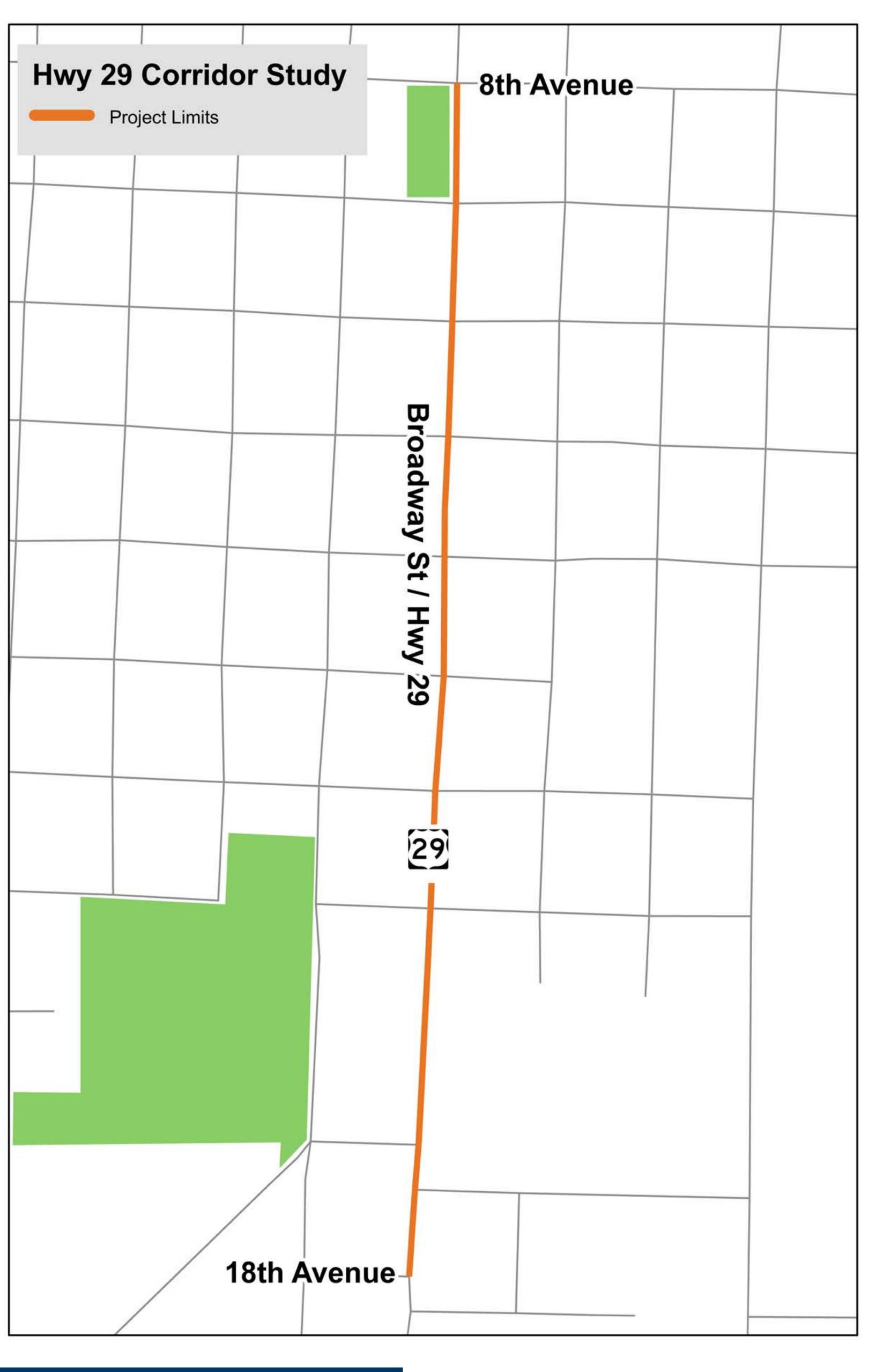
MnDOT, in partnership with the City of Alexandria, is conducting a corridor study to evaluate improvements that can be made along Highway 29 in Alexandria. The study will also examine the future transportation and mobility needs to develop a long-term vision for the corridor.

To work more closely with the community; local leaders, residents and business owners will work directly with project staff throughout the study. This partnership allows for a direct connection to the community through a transparent and collaborative process.

Goals of the Study:

- Identify the future corridor vision
- Improve access and traffic control
- Maintain safe and efficient operations
- Consider multimodal enhancements

HIGHWAY 29 CORRIDOR STUDY



SCAN THIS QR CODE THE PROJECT WEBS









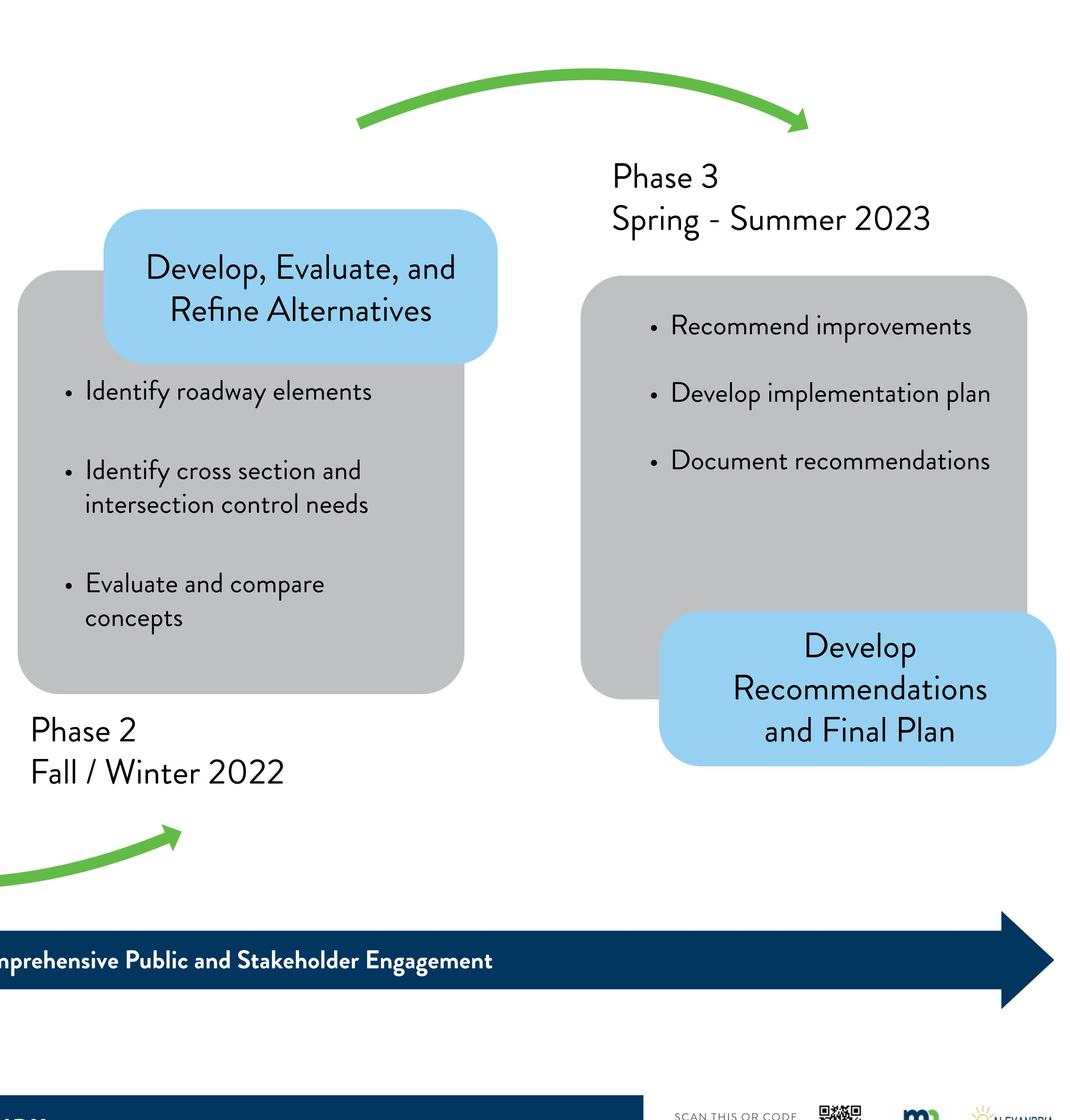
HOW WILL THE STUDY BE CONDUCTED?

Phase 1 Summer / Fall 2022

- Identify existing and future traffic and safety concerns
- Identify potential corridor users
- Understand issues and concerns to identify priorities

Gather Input, Determine Needs, Evaluate Existing Conditions

HIGHWAY 29 CORRIDOR STUDY



Comprehensive Public and Stakeholder Engagement





SCAN THIS QR CODE FOR THE PROJECT WEBSI







CORRIDOR BACKGROUND



In the last 5 years, there have been 33 crashes, including 2 involving a person bicycling. All intersections had a crash rate below statewide averages.



There are 34 access points along the corridor. All driveways can be accessed from the north and south.

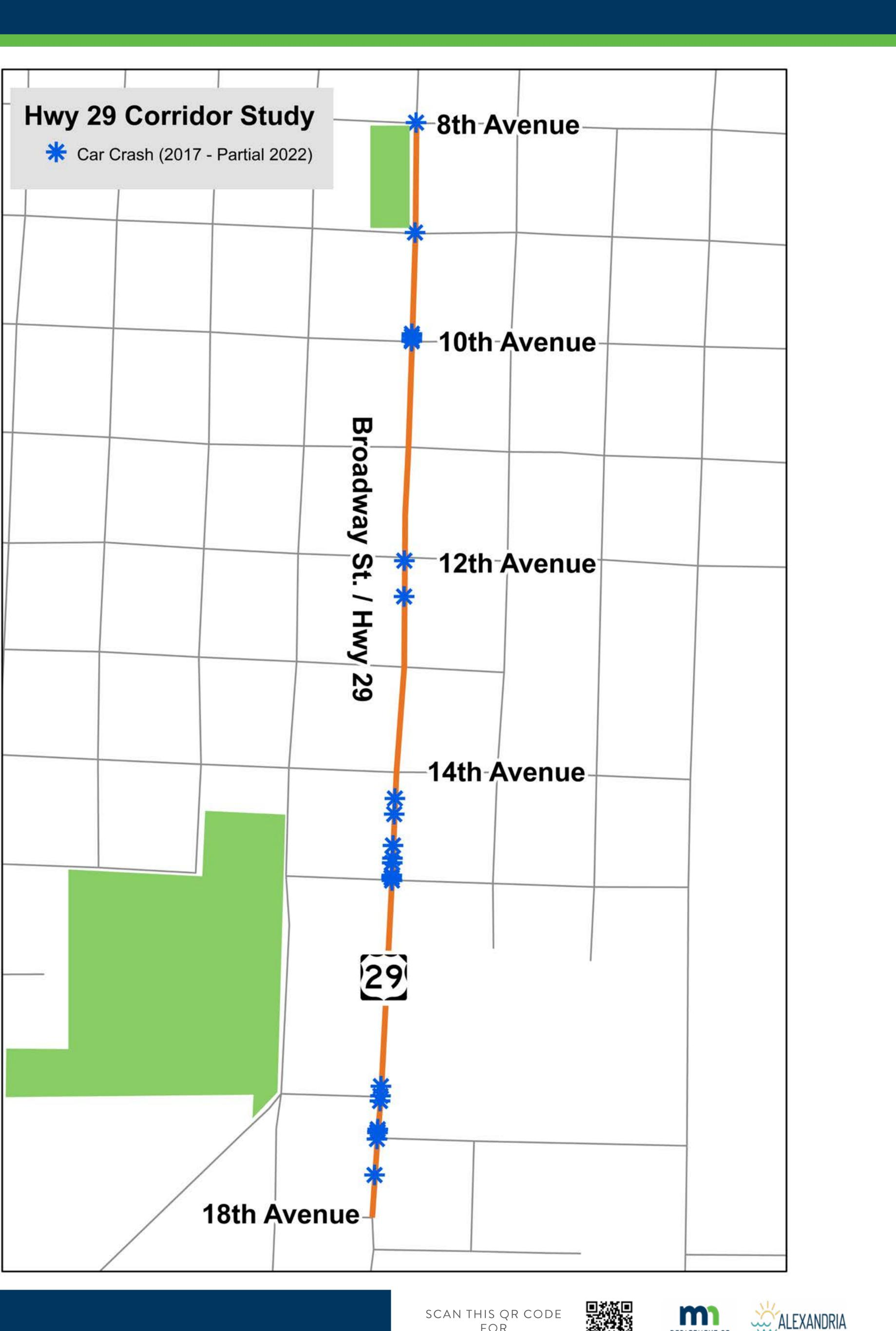


Remaining Service Life (RSL) of this segment's pavement is "low" meaning it will only last 0-3 more years.



Hwy 29 is identified as a City Bike Route per the 2010 Pedestrian Enhancements Study. Currently, no infrastructure exists beyond sidewalks and crosswalks.

HIGHWAY 29 | CORRIDOR STUDY




SCAN THIS QR CODE THE PROJECT WEBSIN







CORRIDOR BACKGROUND



This area does not include any wetlands or historic locations.




All traffic movements are operating at an acceptable level of service (LOS).



Daily occupancy of on-street parking spaces on Hwy 29 peaks at 29 percent.

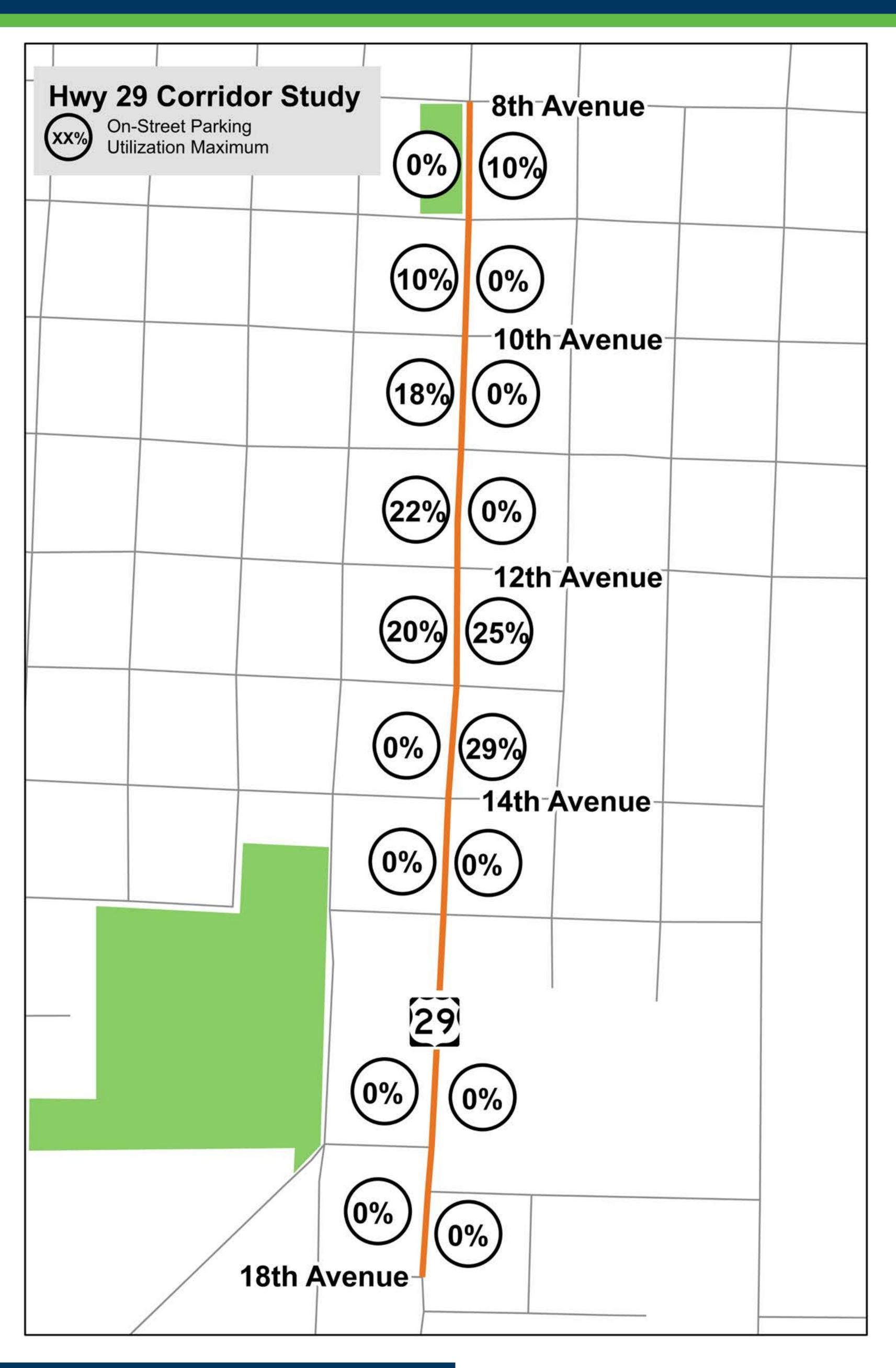


Hwy 29 is used for both commuter and local transit service.



Utilities along this corridor include electric, fiber optic, water, sanitary sewer, and storm sewer.

HIGHWAY 29 CORRIDOR STUDY



SCAN THIS QR CODE FOR THE PROJECT WEBSITE









PROJECT SURVEY

Please place a sticker on the scale of 1-10 for the following questions...

How would you feel about narrowing the corridor? (Not comfortable narrowing)

How would you feel about adding medians? (Not comfortable adding)

How do you feel about current access to businesses? (Not enough access)

HIGHWAY 29 CORRIDOR STUDY



3

(Yes, let's narrow) 5

4

4

(Yes, let's add medians) 5

(Get rid of access) 5





SCAN THIS QR CODE FOR THE PROJECT WEBSITE





PROJECT SURVEY

Please place a sticker on the scale of 1-10 for the following questions...

How do you feel about the current traffic signals? (There are too many) 7

How would you feel about roundabouts? (I don't think they would work here)

How do you feel about turning onto/from Hwy 29? (I find it hard to turn onto/off Hwy 29)

HIGHWAY 29 CORRIDOR STUDY



3

3



(There are not enough) 5

4

(I think they could work here) 4 5

(I find it easy to turn onto/off Hwy 29)











PROJECT SURVEY

Please place a sticker on the scale of 1-10 for the following questions...

How important is on-street parking to you? (I need it and use it often)

How do you feel about multi-use trails? (I don't think they would work here)

How do you use this corridor? (Place a dot at ALL options you use)

Walking

Biking

HIGHWAY 29 CORRIDOR STUDY



3

3

Transit

(I do not need on-street parking here) 4

(I think they could work here) 5 4

Carpool

Car







SCAN THIS QR CODE FOR THE PROJECT WEBSITE











Share your input using the interactive map!



Take the study survey!



Mary Safgren MnDOT Project Manager mary.safgren@state.mn.us 218-846-7987

HIGHWAY 29 | CORRIDOR STUDY

Contact us!

Britt Berner

SCAN THIS QR CODE FOR THE PROJECT WEBSITE







Public Engagement Specialist bberner@stonebrookeengineering.com (952) 395-5305

Visit the study website. Sign up for email updates: mndot.gov/d4/projects/hwy298thave

