

DEPARTMENT OF TRANSPORTATION

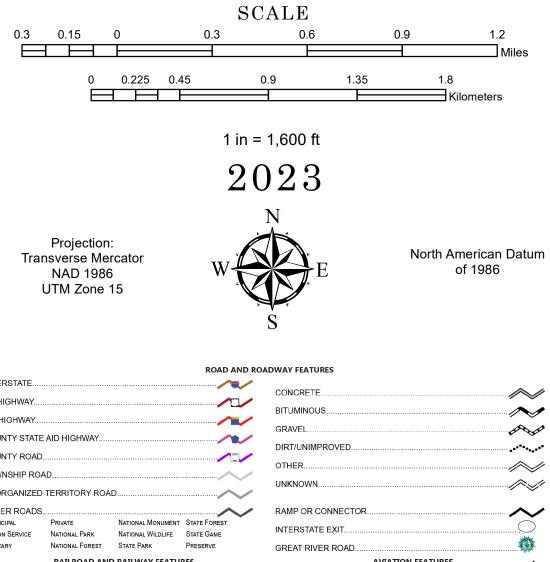
To request information from this document in an alternative format, call 651-366-4718 or 1-800-657-3774 (Greater Minnesota); 711 or 1-800-627-3529 (Minnesota Relay). You may also send an e-mail to ADA request.dot@state.mn.us. (Please request at least one week in advance.)


TOWNSHIP OF MOORHEAD

TOWNSHIP OF MOORHEAD

PREPARED BY THE MINNESOTA DEPARTMENT OF TRANSPORTATION OFFICE OF TRANSPORTATION SYSTEM MANAGEMENT

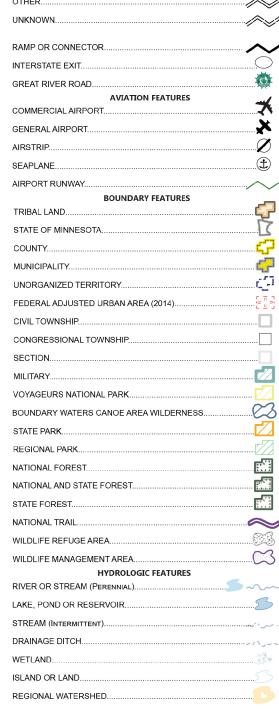
IN COOPERATION WITH U.S. DEPARTMENT OF TRANSPORTATION FEDERAL HIGHWAY ADMINISTRATION







COUNTY STATE	AID HIGHWAY		~
COUNTY ROAD.			
TOWNSHIP ROA	\D		\sim
UNORGANIZED	TERRITORY ROAD	D	\sim
OTHER ROADS. MUNICIPAL INDIAN SERVICE MILITARY	Private National Park National Forest	National Monument National Wildlife State Park	
		RAILWAY FEATU	
	DER STATION (Aw STATION (Commu		=
	STATION (COMMU		
GREEN LINE.		TURE FEATURES	7
LONG BRIDGE (300' or Greater S	ipan)	······
MAJOR BRIDGE	(20' to 300' Span)		·····
MINOR BRIDGE	(5' то 20' Span)		×
DAM			
LOCK AND DAM			
ē		CENTERS	\bigcirc
STATE CAPITAI	COUNTY SEAT	O CITY CENTER	
			COMMUNITY
MNDOT OFFICE	PUBLIC SER	VICE FEATURES	^
	STATION		
	OL DISTRICT OFFI		
	INFORMATION CEI		
	LL SERVICE)		
	JLT TOILET)		
	r or Pit Toilet)		
PARK AND RIDE	LOT		<u>P-R</u>
PORT OF ENTR	Y		
PUBLIC ACCESS POINT			2
MN STATE COLL	EGE AND UNIVER	SITY SYSTEM (MI	NSCU)
UNIVERSITY OF	MN SYSTEM		
	MN SYSTEM		
			₩
FAIRGROUNDS.		FEATURES	
FAIRGROUNDS. STATE HISTORIC	CULTURAL	FEATURES	
FAIRGROUNDS. STATE HISTORIC HISTORIC DISTR	CULTURAL	FEATURES	т НD





Population (U.S Census 2010): 169

CLAY COUNTY

TWP 139 RNG 48